

PAD SITE OPPORTUNITY PERRIN BEITEL ROAD SAN ANTONIO, TEXAS

LOCATION: The property is located at 11714 Perrin Beitel Road, just south of

Thousand Oaks Drive and north of Naco Perrin Blvd.

SIZE: 2.172 +/- Acres (Vacant Land)

FRONTAGE: Approximately 450 feet on Perrin Beitel Road

UTILITIES: Electricity: City Public Service

Sewer: San Antonio Water System (SAWS)

Water: San Antonio Water System (SAWS)

Gas: City Public Service

 $Prospective\ buyers\ should\ retain\ an\ independent\ engineer\ to\ verify\ the\ location,$

accessibility and capacity of all utilities.

ZONING: The property is zoned C-2 in the City of San Antonio.

Prospective buyers should verify the zoning and permitted uses for this property

with the appropriate governing authority.

FLOOD PLAIN: FEMA shows some 100-year flood plain on the property. See Site

Plan.

TOPOGRAPHY: The site has a gentle slope. Drainage is to the southwest. See Site

Plan.

EASEMENTS: Utility easements are on the property.

DEED

RESTRICTIONS: None of record.



TRAFFIC COUNT: Texas Department of Transportation 2023 maps indicate 18,800

vehicles per day on Perrin Beitel, just south of the property.

DEMOGRAPHICS:

	1-mile	3-mile	5-mile
Population 2024 Estimate:	11,021	97,350	266,079
5 Year Projection:	10,598	96,216	266,358
Average Household Income:	\$62,781	\$81,539	\$93,050

Source: U.S. Bureau of the Census, 2020 Census of Population and Housing. ESRI forecasts for 2024 and 2029.

AREA

DEVELOPMENT: The property is completely surrounded by commercial and

residential development which includes HEB, Wal-Mart,

McDonalds, and many more.

INVESTMENT: \$17.00 per square foot; \$1,608,409.44

COMMENTS:

Excellent visibility and access

Prime commercial location on a major thoroughfare in

northeast San Antonio

☐ Improvements have been removed.

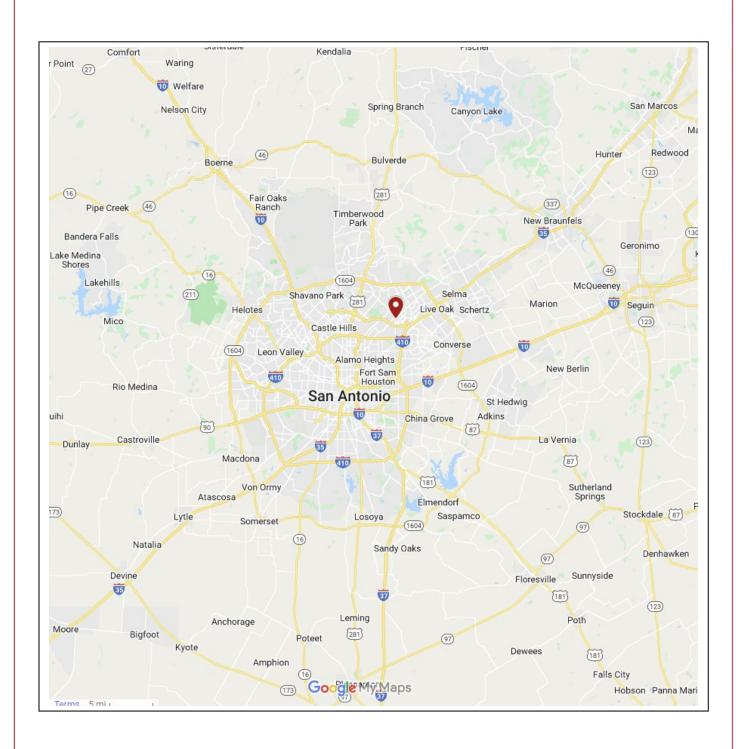
FOR INFORMATION CONTACT: ELDON ROALSON, CCIM or MATT HOWARD

Phone: (210) 496-5800 • Fax: (210) 496-5809 • Email: <u>eldon@roalson.com</u> / <u>mhoward@roalson.com</u>

www.roalson.com



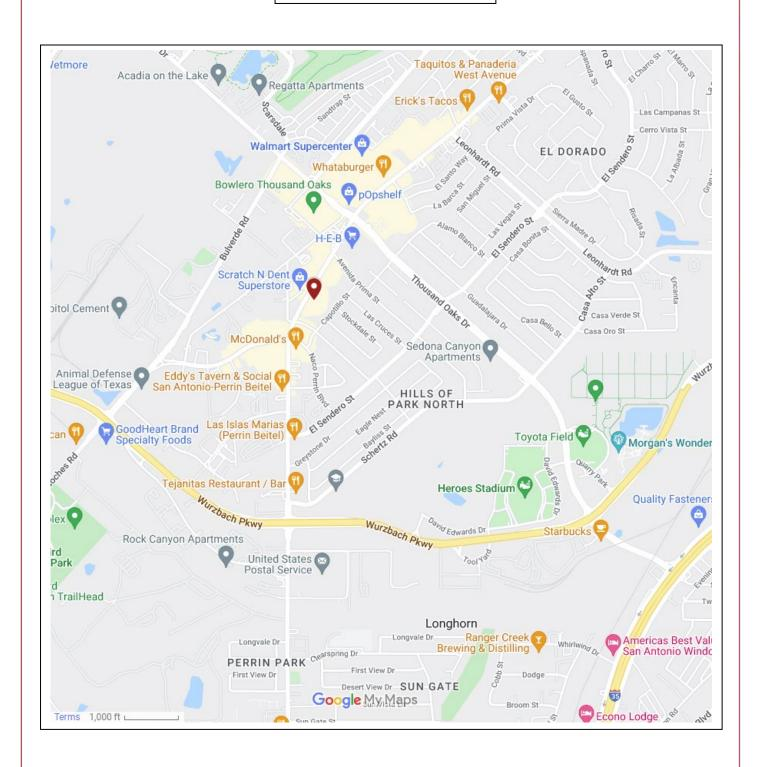
Location Map



This information is furnished by Roalson Interests, Inc. a Texas licensed real estate broker. All information furnished regarding this property is from sources deemed reliable, however, no independent investigation of these sources and no warranty or representation is made or implied as to the accuracy or completeness thereof and same is submitted subject to errors, omissions, change of price or other conditions, prior sale, lease or withdrawal, from market without notice.



Area Map



This information is furnished by Roalson Interests, Inc. a Texas licensed real estate broker. All information furnished regarding this property is from sources deemed reliable, however, no independent investigation of these sources and no warranty or representation is made or implied as to the accuracy or completeness thereof and same is submitted subject to errors, omissions, change of price or other conditions, prior sale, lease or withdrawal, from market without notice.



Aerial Map

Texas, AC +/-



Boundary

Matt Howard mhoward@roalson.com





Aerial Map

Texas, AC +/-





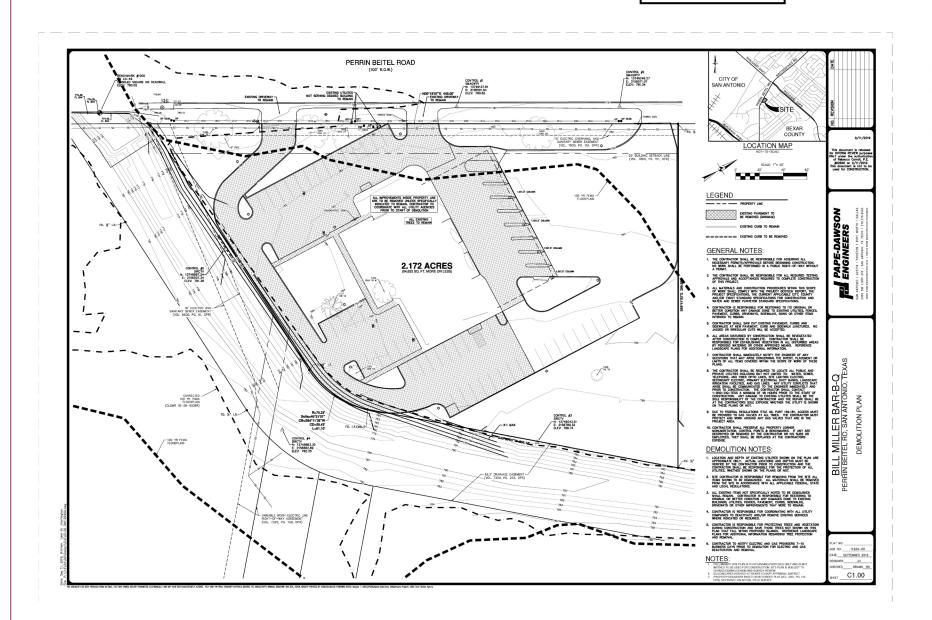
Boundary

Matt Howard mhoward@roalson.com





Site Plan



This information is furnished by Roalson Interests, Inc. a Texas licensed real estate broker. All information furnished regarding this property is from sources deemed reliable, however, no independent investigation of these sources and no warranty or representation is made or implied as to the accuracy or completeness thereof and same is submitted subject to errors, omissions, change of price or other conditions, prior sale, lease or withdrawal, from market without notice.



DEMOGRAPHIC OVERVIEW

September 22, 2024

11714 PERRIN BEITEL ROAD, SAN ANTONIO, TX

	1.0 Miles:	3.0 Miles:	5.0 Miles:
Population			
2020 Census	11,419	97,994	264,138
2024 Estimate	11,021	97,350	266,079 266,358
5 Year Projection	10,598	96,216	
Households			
2020 Census	5,133	39,776	104,839
2024 Estimate	5,002	39,845	106,821
5 Year Projection	4,880	39,899	108,200
2024 Population by Race			
White	42.3%	47.4%	48.3%
Black	12.3%	10.3%	10.4%
Asian or Pacific Islander	1.9%	2.7%	3.5%
American Indian	1.4%	1.1%	1.1%
2024 Population by Ethnicity			
Hispanic Origin	58.2%	50.8%	48.4%
2024 Total Housing Units			
Owner-Occupied	1,859	22,605	62,474
Renter-Occupied	3,143	17,240	44,347
Average Household Size	2.20	2.43	2,47
2024 Household Income			
Income \$ 0 - \$15,000	8.3%	8.2%	7.3%
Income \$ 15,000 - \$24,999	11.7%	8.4%	7.0%
Income \$ 25,000 - \$34,999	14.1%	8.3%	6.9%
Income \$ 35,000 - \$49,999	13.7%	12.0%	11.1%
Income \$ 50,000 - \$74,999	23.4%	21.3%	20.7%
Income \$ 75,000 - \$99,999	16.4%	16.0%	16.0%
Income \$ 100,000 - \$149,999	9.2%	15.4%	15.6%
Income \$ 150,000 - \$199,999	1.4%	6.2%	8.7%
Income \$200,000 +	1.9%	4.2%	6.6%
Average Household Income	\$62,781	\$81,539	\$93,050
Median Household Income	\$51,511	\$62,884	\$69,768
Per Capita Income	\$27,782	\$33,430	\$37,231

Source: U.S. Bureau of the Census, 2020 Census of Population and Housing. ESRI forecasts for 2024 and 2029.

PROPERTY DISCLOSURE STATEMENT

As to the subject property, Roalson Interests, Inc. ("Broker") makes no warranties, representations or guarantees regarding the structural integrity, soundness or suitability, for any purpose, of any improvements which may be located on the property. Furthermore, Broker makes no warranties, representations or guarantees regarding any prior uses of the property or the nature and condition of the property, including, without limitation, (1) the water, soil and geology and the existence of any environmental hazards or conditions thereon (including, but not limited to, the presence of underground storage tanks, asbestos, radon, contaminated soil or hazardous substances), or the property's compliance with any applicable laws rules or regulations regarding such substances; and (2) the compliance of the property or its operation (past, present or future) with any building codes, laws, ordinances or regulations of any government or other body.

Broker does not have the technical expertise to either determine whether any improvements are in compliance with ADA requirements or to advise a principal on the requirements of the ADA. You are advised to contact an attorney, contractor, architect, engineer or other qualified professional of your own choosing to determine to what degree, if at all, ADA impacts the subject property.

Regarding the above items, any potential PURCHASER will rely solely on its own investigation of the property. Any information provided or to be provided, with respect to the property by Broker was obtained from sources deemed reliable but is in no way warranted or guaranteed by Broker. Broker has not made any independent investigation or verification of such information, and does not make any representations as to the accuracy or completeness of such information.

BROKER: ROALSON INTERESTS, INC. BUILDING 2, SUITE 206 2338 NORTH LOOP 1604 SAN ANTONIO, TEXAS 78248



Information About Brokerage Services

2-10-2025

EQUAL HOUSING
OPPORTUNITY

Texas law requires all real estate license holders to give the following informa•on about brokerage services to prospec•ve buyers, tenants, sellers and landlords.

TYPES OF REAL ESTATE LICENSE HOLDERS:

- · A BROKER is responsible for all brokerage ac vi es, including acts performed by sales agents sponsored by the broker.
- A SALES AGENT must be sponsored by a broker and works with clients on behalf of the broker.

A BROKER'S MINIMUM DUTIES REQUIRED BY LAW (A client is the person or party that the broker represents):

- · Put the interests of the client above all others, including the broker's own interests;
- · Inform the client of any material informa on about the property or transac on received by the broker;
- · Answer the client's quesions and present any offer to or counter-offer from the client; and
- · Treat all pares to a real estate transace on honestly and fairly.

A LICENSE HOLDER CAN REPRESENT A PARTY IN A REAL ESTATE TRANSACTION:

AS AGENT FOR OWNER (SELLER/LANDLORD): The broker becomes the property owner's agent through an agreement with the owner, usually in a wri©en lis•ng to sell or property management agreement. An owner's agent must perform the broker's minimum du•es above and must inform the owner of any material informa•on about the property or transac•on known by the agent, including informa•on disclosed to the agent or subagent by the buyer or buyer's agent. An owner's agent fees are not set by law and are fully nego•able.

AS AGENT FOR BUYER/TENANT: The broker becomes the buyer/tenant's agent by agreeing to represent the buyer, usually through a wri©en representa•on agreement. A buyer's agent must perform the broker's minimum du•es above and must inform the buyer of any material informa•on about the property or transac•on known by the agent, including informa•on disclosed to the agent by the seller or seller's agent. A buyer/tenant's agent fees are not set by law and are fully nego•able.

AS AGENT FOR BOTH - INTERMEDIARY: To act as an intermediary between the par•es the broker must first obtain the wri©en agreement of *each party* to the transac•on. The wri©en agreement must state who will pay the broker and, in conspicuous bold or underlined print, set forth the broker's obliga•ons as an intermediary. A broker who acts as an intermediary:

- · Must treat all pares to the transace on impareally and fairly;
- · May, with the parles' wri©en consent, appoint a different license holder associated with the broker to each party (owner and buyer) to communicate with, provide opinions and advice to, and carry out the instruc•ons of each party to the transac•on.
- · Must not, unless specifically authorized in wriong to do so by the party, disclose:
 - o that the owner will accept a price less than the wri©en asking price;
 - o that the buyer/tenant will pay a price greater than the price submi©ed in a wri©en offer; and
 - o any confiden•al informa•on or any other informa•on that a party specifically instructs the broker in wri•ng not to disclose, unless required to do so by law.

AS SUBAGENT: A license holder acts as a subagent when aiding a buyer in a transac•on without an agreement to represent the buyer. A subagent can assist the buyer but does not represent the buyer and must place the interests of the owner first.

TO AVOID DISPUTES, ALL AGREEMENTS BETWEEN YOU AND A BROKER SHOULD BE IN WRITING AND CLEARLY ESTABLISH:

- · The broker's duees and responsibilies to you, and your obligaeons under the representaeon agreement.
- · Who will pay the broker for services provided to you, when payment will be made and how the payment will be calculated.

LICENSE HOLDER CONTACT INFORMATION: This no•ce is being provided for informa•on purposes. It does not create an obliga•on for you to use the broker's services. Please acknowledge receipt of this no•ce below and retain a copy for your records.

Roalson Interests, Inc.	0338503		(210)496-5800
Licensed Broker /Broker Firm Name or Primary Assumed Business Name	License No.	Email	Phone
Designated Broker of Firm	License No.	Email	Phone
Eldon Roalson	214067	eldon@roalson.com	(210)445-5858
Licensed Supervisor of Sales Agent/	License No.	Email	Phone
Associate Matthew Howard	603462	mhoward@roalson.com	(210)865-4411
Sales Agent/Associate's Name	License No.	Email	Phone
Buyer/Ten	ant/Seller/Landlo	rd Initials Date	